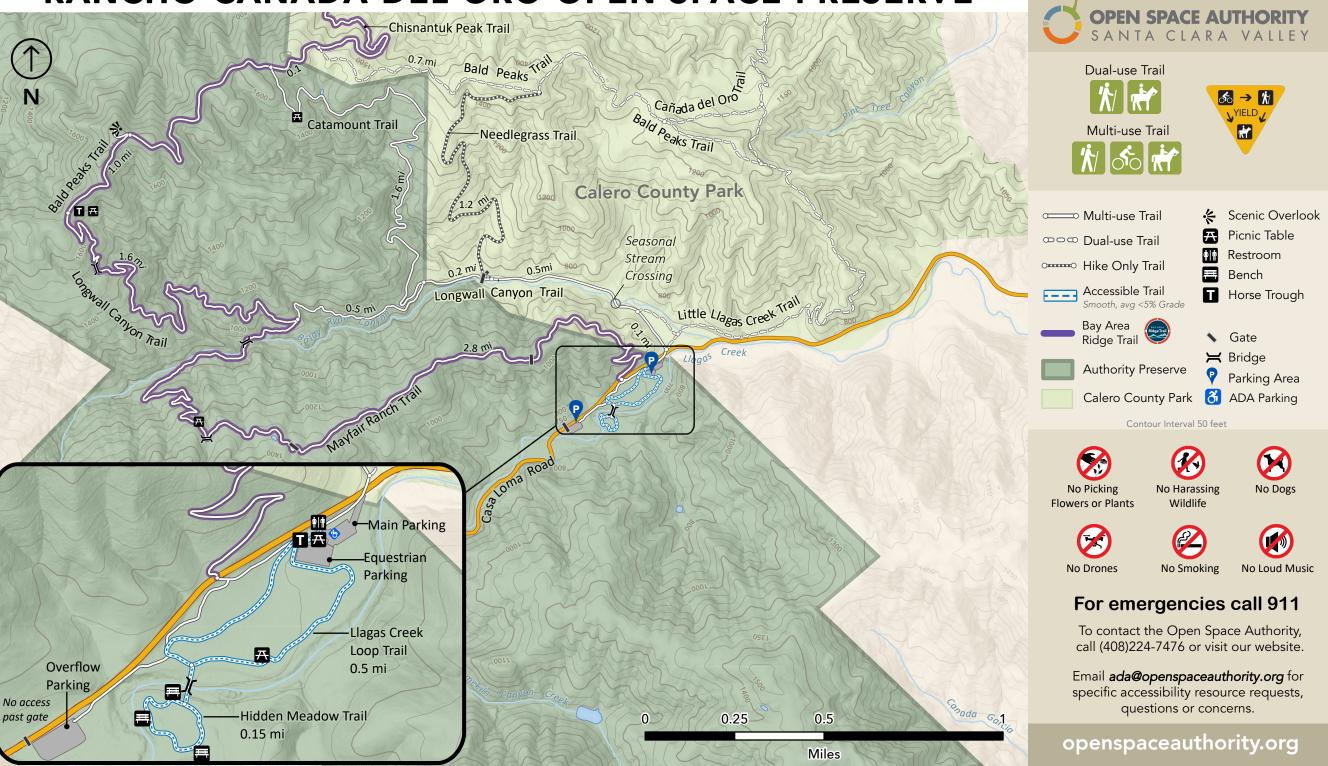
RANCHO CAÑADA DEL ORO OPEN SPACE PRESERVE



RECOMMENDED HIKES

Accessible Trails: Llagas Creek Loop, 👔 **Bridge and Hidden Meadow Trail**

Distance: 0.7 miles | **Average grade**: <5% The paved Llagas Creek Loop is perfect for all abilities, including beginning hikers and families with young children. This trail starts at the parking area and winds through a meadow teeming with wildlife, including wild turkeys and deer. Look up to spot turkey vultures, red-tailed hawks. Western bluebirds and acorn woodpeckers soaring overhead. Along the way, enjoy a peaceful picnic at a wheelchair-accessible table beside the glistening creek. The Llagas Creek Bridge connects this loop to the Hidden Meadow Trail, a gentle, non-paved accessible loop trail offering even more opportunities to explore and enjoy interpretation about the surrounding environment.

Mayfair-Longwall Canyon Loop Trail

Distance: 4.1 miles | Elevation change:

The 2.8-mile Mayfair Ranch Trail starts at the parking area and climbs through blue oak woodlands and grasslands, where you'll gain 500 feet in elevation and take in sweeping vistas of the Santa Cruz Mountains. After descending into Baldy Ryan Canyon, you'll cross a creek and join the Longwall Canyon Trail. The hike continues with a 1.3-mile stretch on the Longwall Canyon Trail, which crosses over into Calero County Park then takes you back to the parking area.

Mayfair-Catamount Big Loop Trail

Distance: 7.8 miles | Elevation change:

From the Mayfair Ranch Trail, take the fork for Longwall Canyon/Bald Peaks Trail. This 1.6-mile trail takes you to the summit with panoramic views of Almaden Valley, Diablo Range and surrounding ridges. Take a rest stop at a picnic table and then continue on the 1-mile Bald Peaks Trail to the 1.6-mile Catamount Trail with steep and moderate stretches as it rejoins the Longwall Canyon Trail. The hike continues with a 0.8-mile stretch on the Longwall Canyon Trail, which crosses over into Calero County Park then takes you back to the parking area.

TRAIL RULES & SAFETY

• From April 16 to Sept. 15, hours are 6:00 a.m. to sunset. From Sept. 16 through April 15, hours are 7:00 a.m. to sunset.

- Mountain biking, hiking and horseback riding are permitted only on designated trails.
- Pets are not permitted in the preserve at any time.
- Fires, fireworks and smoking are strictly prohibited.
- Do not feed, disturb, harass or kill wildlife. Hunting, trapping and fishing are not allowed.
- Do not collect, remove, destroy or deface any natural or human-made object.
- No water is available at trailheads, at the parking lot or along the trails.
- Keep a respectful distance from cattle and approach slowly if they block the trail, allowing them to move on their own. Avoid loud noises, touching or close-up photos. Always close gates behind you to help keep cattle contained.

BE PREPARED


Always carry water. For maximum comfort, dress in layers for a range of weather conditions. Pack snacks or lunch, especially if you're hiking with children. Bring a hat, sunblock and a simple first aid kit. Horseback riders and cyclists should also plan for the care and maintenance of their transportation. Finally, be aware of your fitness level and abilities, especially when venturing out alone or on especially challenging hikes or rides.

DIRECTIONS

Rancho Cañada del Oro Open Space Preserve

- From Hwy 101 or Hwy 85
- West on Bailey Avenue
- Left on McKean Road
- Right on Casa Loma Road

Rev April 2025 Photo Credits: Rancho Cañada del Oro and Mayfair Ranch Trail, Derek Neumann; Buck, OSA Wildlife Cam



Rancho Cañada del Oro **Open Space Preserve**



Welcome!

limited mobility.

The 5,432-acre Rancho Cañada del Oro Open **Space Preserve** is located in the foothills of the Santa Cruz Mountains in South Santa Clara County. Two glistening creeks run through mixed oak woodlands and grasslands. Wildlife roam throughout the preserve, and wildflowers adorn the meadows and hillsides in the spring. This preserve contains 12 miles of multi-use trails, including two accessible trails, which provide full nature experiences for visitors with

The Open Space Authority acquired Rancho Cañada del Oro in 2000, with the generous support of Prop 12, Peninsula Open Space Trust, the City of San José, California Coastal Conservancy, Department of Parks and Recreation, the County of Santa Clara and the Gordon and Betty Moore Foundation. The Llagas Creek Bridge and Hidden Meadow Trail project was made possible with \$1.12 million in funding from State Parks' Per Capita Program and is an example of how the Open Space Authority is Investing in Nature.



ABOUT THE OPEN SPACE AUTHORITY

Since 1993, the Open Space Authority has protected 30,000 acres of open space, natural areas, watersheds and wildlife habitat—providing outdoor recreation opportunities and preserving the natural beauty and environmental health of Santa Clara County. Our open space preserves are open seven days a week, 365 days of the year.

> Learn more about the Open Space Authority at openspaceauthority.org

RECOMMENDED HIKES

Accessible Trails: Llagas Creek Loop, 👔 **Bridge and Hidden Meadow Trail**

Distance: 0.7 miles | **Average grade**: <5% The paved Llagas Creek Loop is perfect for all abilities, including beginning hikers and families with young children. This trail starts at the parking area and winds through a meadow teeming with wildlife, including wild turkeys and deer. Look up to spot turkey vultures, red-tailed hawks. Western bluebirds and acorn woodpeckers soaring overhead. Along the way, enjoy a peaceful picnic at a wheelchair-accessible table beside the glistening creek. The Llagas Creek Bridge connects this loop to the Hidden Meadow Trail, a gentle, non-paved accessible loop trail offering even more opportunities to explore and enjoy interpretation about the surrounding environment.

Mayfair-Longwall Canyon Loop Trail

Distance: 4.1 miles | Elevation change:

The 2.8-mile Mayfair Ranch Trail starts at the parking area and climbs through blue oak woodlands and grasslands, where you'll gain 500 feet in elevation and take in sweeping vistas of the Santa Cruz Mountains. After descending into Baldy Ryan Canyon, you'll cross a creek and join the Longwall Canyon Trail. The hike continues with a 1.3-mile stretch on the Longwall Canyon Trail, which crosses over into Calero County Park then takes you back to the parking area.

Mayfair-Catamount Big Loop Trail

Distance: 7.8 miles | Elevation change:

From the Mayfair Ranch Trail, take the fork for Longwall Canyon/Bald Peaks Trail. This 1.6-mile trail takes you to the summit with panoramic views of Almaden Valley, Diablo Range and surrounding ridges. Take a rest stop at a picnic table and then continue on the 1-mile Bald Peaks Trail to the 1.6-mile Catamount Trail with steep and moderate stretches as it rejoins the Longwall Canyon Trail. The hike continues with a 0.8-mile stretch on the Longwall Canyon Trail, which crosses over into Calero County Park then takes you back to the parking area.

TRAIL RULES & SAFETY

• From April 16 to Sept. 15, hours are 6:00 a.m. to sunset. From Sept. 16 through April 15, hours are 7:00 a.m. to sunset.

- Mountain biking, hiking and horseback riding are permitted only on designated trails.
- Pets are not permitted in the preserve at any time.
- Fires, fireworks and smoking are strictly prohibited.
- Do not feed, disturb, harass or kill wildlife. Hunting, trapping and fishing are not allowed.
- Do not collect, remove, destroy or deface any natural or human-made object.
- No water is available at trailheads, at the parking lot or along the trails.
- Keep a respectful distance from cattle and approach slowly if they block the trail, allowing them to move on their own. Avoid loud noises, touching or close-up photos. Always close gates behind you to help keep cattle contained.

BE PREPARED


Always carry water. For maximum comfort, dress in layers for a range of weather conditions. Pack snacks or lunch, especially if you're hiking with children. Bring a hat, sunblock and a simple first aid kit. Horseback riders and cyclists should also plan for the care and maintenance of their transportation. Finally, be aware of your fitness level and abilities, especially when venturing out alone or on especially challenging hikes or rides.

DIRECTIONS

Rancho Cañada del Oro Open Space Preserve

- From Hwy 101 or Hwy 85
- West on Bailey Avenue
- Left on McKean Road
- Right on Casa Loma Road

Rev April 2025 Photo Credits: Rancho Cañada del Oro and Mayfair Ranch Trail, Derek Neumann; Buck, OSA Wildlife Cam



Rancho Cañada del Oro **Open Space Preserve**



Welcome!

limited mobility.

The 5,432-acre Rancho Cañada del Oro Open **Space Preserve** is located in the foothills of the Santa Cruz Mountains in South Santa Clara County. Two glistening creeks run through mixed oak woodlands and grasslands. Wildlife roam throughout the preserve, and wildflowers adorn the meadows and hillsides in the spring. This preserve contains 12 miles of multi-use trails, including two accessible trails, which provide full nature experiences for visitors with

The Open Space Authority acquired Rancho Cañada del Oro in 2000, with the generous support of Prop 12, Peninsula Open Space Trust, the City of San José, California Coastal Conservancy, Department of Parks and Recreation, the County of Santa Clara and the Gordon and Betty Moore Foundation. The Llagas Creek Bridge and Hidden Meadow Trail project was made possible with \$1.12 million in funding from State Parks' Per Capita Program and is an example of how the Open Space Authority is Investing in Nature.



ABOUT THE OPEN SPACE AUTHORITY

Since 1993, the Open Space Authority has protected 30,000 acres of open space, natural areas, watersheds and wildlife habitat—providing outdoor recreation opportunities and preserving the natural beauty and environmental health of Santa Clara County. Our open space preserves are open seven days a week, 365 days of the year.

> Learn more about the Open Space Authority at openspaceauthority.org